

21, Poseidonos Ave., Alimos 174 55, Greece
Tel.: +30 210 9837 312 - 13, Fax: +30 210 9837 528
Web Site: www.sunyachting.gr
E-mail: info@sunyachting.gr
License Nr GNTO 04085

SUN YACHTING CREECE & TRAVEL HOLIDAYS LTD ALPHA BANK & PIRAEUS BANK

















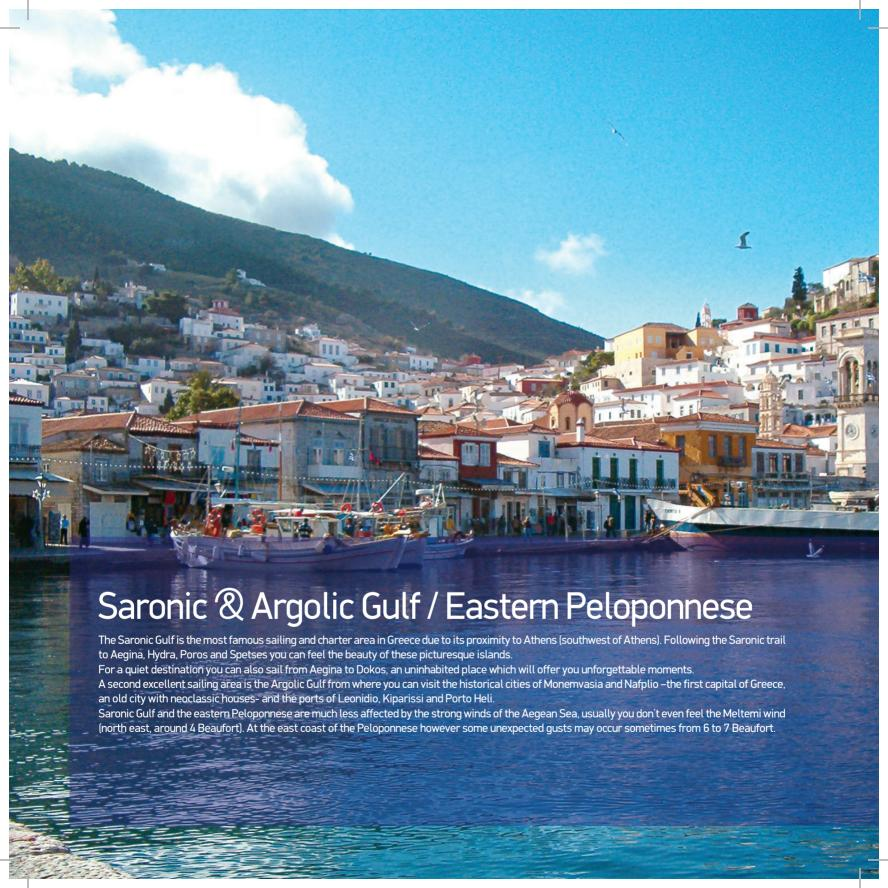



Sailing a life time experience













Base Marina Alimos

One week sailing

Cyclades Route

Alimos - Kea	38 n.m.
Kea - Syros (Finikas)	32 n.m.
Syros - Mykonos	24 n.m.
Mykonos - Paros	24 n.m.
Paros - Serifos	30 n.m.
Serifos - Kithnos	21 n.m.
Kithnos - Alimos	42 n.m.

Two weeks sailing

Cvclades Route

Alimos - Kea	38 n.m.
Kea - Syros	32 n.m.
Syros - Tinos	18 n.m.
Tinos - Mykonos	10 n.m.
Mykonos - Paros	24 n.m.
Paros - Koufonisia	27 n.m.
Koufonisia - los	17 n.m.
los - Santorini	24 n.m.
Santorini - Folegandros	27 n.m.
Folegandros - Milos	30 n.m.
Milos - Sifnos	22 n.m.
Sifnos - Serifos	12 n.m.
Serifos - Kithnos	21 n.m.
Kithnos - Alimos	42 n m

Base Marina Alimos Athens

One week sailing

Saronic & Argolic Gulf

Alimos - Epidavros	30 n.m.
Epidavros - Poros	20 n.m.
Poros - Hydra	13 n.m.
Hydra - Spetses	15 n.m.
Spetses - Hermioni	10 n.m.
Hermioni - Aegina	33 n.m.
Aegina - Alimos	17 n.m.

Base Marina Alimos Athens

Two weeks sailing

Saronic, Argolic Gulf & Eastern Peloponnese

Alimos - Aegina (main port)	17 n.m.
Aegina -Epidavros	14 n.m.
Epidavros - Poros	20 n.m.
Poros - Hydra	13 n.m.
Hydra - Porto Heli	18 n.m.
Porto Heli - Nafplio	23 n.m.
Nafplio - Leonidion	26 n.m.
Leonidion - Monemvasia	30 n.m.
Monemvasia - Kyparissi	18 n.m.
Kyparissi - Spetses	20 n.m.
Spetses - Hermioni	10 n.m.
Hermioni - Aegina (Perdika)	30 n.m.
Perdika – Sounio	27 n.m.
Sounio – Alimos	22 n.m.







Base Marina Lefkas or Preveza

one week sailing

Lefkas/Preveza - Syvota	35 n.m.
Syvota - Corfu	28 n.m.
Corfu - Paxoi	32 n.m.
Paxoi - Fiskardo	48 n.m.
Fiskardo - Meganisi	18 n.m.
Meganisi - Lefkas	12 n.m.
Lefkas - Preveza	10 n.m.

two weeks sailing

Lefkas/Preveza - Syvota	35 n.m.
Syvota - Corfu	28 n.m.
Corfu - Paxoi	32 n.m.
Paxoi - Fiskardo	48 n.m.
Fiskardo - Ithaca	15 n.m.
Ithaca - Zakinthos	38 n.m.
Zakinthos - Ag. Efthimia	35 n.m.
Ag. Efthimia - Astakos	30 n.m.
Astakos - Kalamos	12 n.m.
Kalamos - Meganisi	10 n.m.
Meganisi - Lefkas	12 n.m.
Lefkas - Preveza	10 n.m.

Base Marina Gouvia Corfu

one week salling		
Corfu - Paxoi	32 n.m.	
Paxoi - Fiskardo	48 n.m.	
Fiskardo - Ithaca	15 n.m.	
Ithaca - Meganisi	20 n.m.	
Meganisi - Parga	42 n.m.	
Parga - Syvota	10 n.m.	
Syvota - Corfu	28 n.m.	

two weeks sailing

Corfu - Paxoi	32 n.m.
Paxoi - Fiskardo	48 n.m.
Fiskardo - Ithaca	15 n.m.
Ithaca - Zakinthos	38 n.m.
Zakinthos - Ag.Efthimia (Cefalonia)	35 n.m.
Ag.Efthimia - Astakos	30 n.m.
Astakos - Kalamos	12 n.m.
Kalamos - Meganisi	10 n.m.
Meganisi - Lefkas	12 n.m.
Lefkas - Parga	32 n.m.
Parga - Syvota	10 n.m.
Syvota - Corfu	28 n.m.

The Ionian Sea


The Ionian Islands - also known in Greece as the 'Eptanisa' (Seven Islands) - are seven main islands located on the western side of mainland Greece. This group of islands includes many smaller islands, but the basic ones are the following: Corfu, Paxoi/Antipaxoi, Lefkas, Ithaca, Kefalonia, Zakynthos (Zante), islands which are off the west coast of Greece in the Ionian Sea. The seventh island, Kythira, is off the southern tip of the Peloponnese, the southern part of the Greek mainland and is included in the region of Attica. Ionian is not the Greece of the popular travel brochure but a shaded green country, sheltering red tiled Latin houses, an eccentric collection of Italian and French architecture and English tastes.

ZAKINTHOS

MYRTIA

The wind and sailing conditions in the Ionian Sea are ideal and predictable. From May to September the wind blows from North-West at Force 2-5. In Spring and Autumn the wind is less strong and blows usually from South-West. It arrives around noon, blows between force 3 to 6 (10 to 25 knots) and dies down at sunset. There may be strong gusts on the leeward side due to the high land (e.g Eastern side of Ithaka and Zakinthos).





Cyclades, West of the Turkish coast. They are a group of 12 larger islands (Tilos, Symi, Samos, Rhodos, Patmos, Nissiros, Leros, Lipsi, Arkii & Fourni, Kos, Kastelorizo, Karpathos & Kasos, Kalymnos, Ikaria, Astypalea) plus 150 smaller in the Aegean Sea, of which 26 are inhabited. They have a rich history, and many of even the smallest inhabited islands boast dozens of Byzantine churches and medieval castles. The largest island is Rhodes, which is also the most popular tourist destination because the sun is shining 300 days annually and offers endless beaches for travelers. Kos is the second most popular island which is near to the Turkish peninsula of Bodrum. There are several unspoilt villages and great anchorage places. In the summer months (June to September inclusive), the prevailing wind is the "Meltemi" coming from the NW-W like in the Cyclades islands and the open Aegean Sea. It begins to blow in mid June, powers-up from end July to early September and weakens off in October. The usual force of the North winds is 4-6 in Beaufort scale and may on occasion reach force 7 or more rarely 8.

Base Marina Kos

one week sailing

Kos - Leros	27 n.m
Leros - Kalymnos	16 n.m
Kalymnos - Nissiros	25 n.m
Nissiros - Tilos	17 n.m
Tilos - Halki	16 n.m
Halki - Symi	28 n.m
Symi - Kos	37 n.m

two weeks sailing

Kos - Kalymnos	16 n.m.
Kalymnos - Leros	16 n.m.
Leros - Patmos	20 n.m.
Patmos - Fourni	20 n.m.
Fourni - Lipsi	25 n.m.
Lipsi - Levitha	24 n.m.
Levitha - Astipalea	32 n.m.
Astipalea - Nissiros	39 n.m.
Nissiros -Tilos	17 n.m.
Tilos - Halki	16 n.m.
Halki - Rhodes	33 n.m.
Rhodes - Symi	22 n.m.
Symi - Kos	37 n.m.

Base Marina Mandraki Rhodes

one week sailing

Rhodes - Symi	23 n.m.
Symi - Nissiros	33 n.m.
Nissiros - Kos	21 n.m.
Kos - Tilos	30 n.m.
Tilos - Halki	18 n.m.
Halki - Rhodes	34 n.m.

two weeks sailing

Rhodes - Symi	23 n.m.
Symi - Tilos	27 n.m.
Tilos - Nissiros	18 n.m.
Nissiros - Kos	21 n.m.
Kos - Kalymnos	16 n.m.
Kalymnos - Leros	16 n.m.
Leros - Astypalea	43 n.m.
Astypalea - Nissiros	37 n.m.
Nissiros - Halki	33 n.m.
Halki - Rhodes	34 n.m.

Volos, Skiathos, Northern Sporades

The Northern Sporades are an archipelago along the east coast of Greece, northeast of the island of Evia, in the Aegean Sea. They consist of 24 islands and the term "Sporades" refers mainly to these islands: Skopelos, Skyros, Alonnisos, Skiathos, Kyra Panagia, Peristera, Gioura, Skantzoura, Piperi, Tsougria. They are found not only in the bigger and smaller islands, but in the North coast of Evia as well and inside the Pagassitikos Gulf (Volos) and the East coast of Thessaly mainland. The first four islands (Skopelos, Skyros, Alonisos and Skiathos) are the greenest islands in Greece and have the most beautiful beaches (such as Koukounaries and Lalaria in Skiathos). as well as many bays, scenic coves and bright white churches. The wind's force in Beaufort scale is 3-5 and may rarely reach Force 7. As it happens in the open Aegean Sea winds begin in late June, blow stronger in July and August, and fade out in the middle of September. On the other hand, a kind of "funnelled" East winds at the channels of Trikeri and Orei (SW of Skiathos isle close to the N part of Evia) shall be taken into consideration. Inside the gulf of Volos (Pagasitikos Gulf), the "rule" is NW winds at Force 2

Base Marina Volos

One week sailing

Volos - N. Trikeri 19 nm
N. Trikeri - Skopelos 32 nm
Skopelos-Trozzi bay- Alonissos 18 nm
Alonissos - Kira Panagia 21 nm
Kira Panagia - Skopelos 32 nm
Skiopelos - Agia Kiriaki 28 nm
Agia Kiriaki - Volos 20nm

two weeks sailing

Volos – N. Trikeri	19 nm
N. Trikeri – Tsougria – Skiathos	24 nm
Skiathos – Lalaria – Skopelos Glossa	25 nm
Skopelos Glossa – Alonissos Patitiri	20 nm
Patitiri – Kira Panagia	15 nm
Kira Panagia – Psathoura (Sea Park)	15 nm
Psathoura – Alonissos (Steni Bala)	24 nm
Steni Bala – Peristera – Skopelos	18 nm
Skopelos – Skantzoura	24 nm
Skantzoura – Skyros Linaria	25 nm
Linaria – Treis Mpoukies – Linaria	10 nm
Linaria – Agnontas Skopelos	35 nm
Agnontas Skopelos – Oreoi Evia	32 nm
Oreoi Evia – Volos	25 nm



Base Marina Skiathos

One week sailing

Skiathos - Skopelos	14 n.m.
Skopelos - Skantzoura	18 n.m.
Skantzoura - Skyros	26 n.m.
Skyros - Peristera	35 n.m.
Peristera - Alonissos	5 n.m.
Alonissos - Skiathos	20 n.m.

two weeks sailing

Chiathan Chanalan	14 n.m.
Skiathos - Skopelos	14 M.M.
Skopelos - Skatzoura	18 n.m.
Skatzoura - Skiros	26 n.m.
Skiros - Peristera	35 n.m.
Peristera - Pelagos	10 n.m.
Pelagos - Allonisos	14 n.m.
Allonisos - Agnodas (Skopelos)	10 n.m.
Agnodas - Glossa (Skopelos)	7 n.m.
Glossa - Koukounaries (Skiathos)	11 n.m.
Koukounaries - Orei (Evia)	19 n.m.
Orei - Trikeri (Volos)	9 n.m.
Trikeri - Skiathos	22 n.m.



Base Marina Lavrion One week sailing

Lavrion - Kea	16 n.m.
Kea - Syros (Finikas)	32 n.m.
Syros - Mykonos	24 n.m.
Mykonos - Paros	24 n.m.
Paros - Serifos	30 n.m.
Serifos - Kithnos	21 n.m.
Kithnos - Lavrion	25 n.m.

Two weeks sailing

Lavrion - Kea	16 n.m.
Kea - Syros	32 n.m.
Syros - Tinos	18 n.m.
Tinos - Mykonos	10 n.m.
Mykonos - Paros	24 n.m.
Paros - Koufonisia	27 n.m.
Koufonisia - los	17 n.m.
los - Santorini	24 n.m.
Santorini - Folegandros	27 n.m.
Folegandros - Milos	30 n.m.
Milos - Sifnos	22 n.m.
Sifnos - Serifos	12 n.m.
Serifos - Kithnos	21 n.m.
Kithnos - Lavrion	25 n.m.

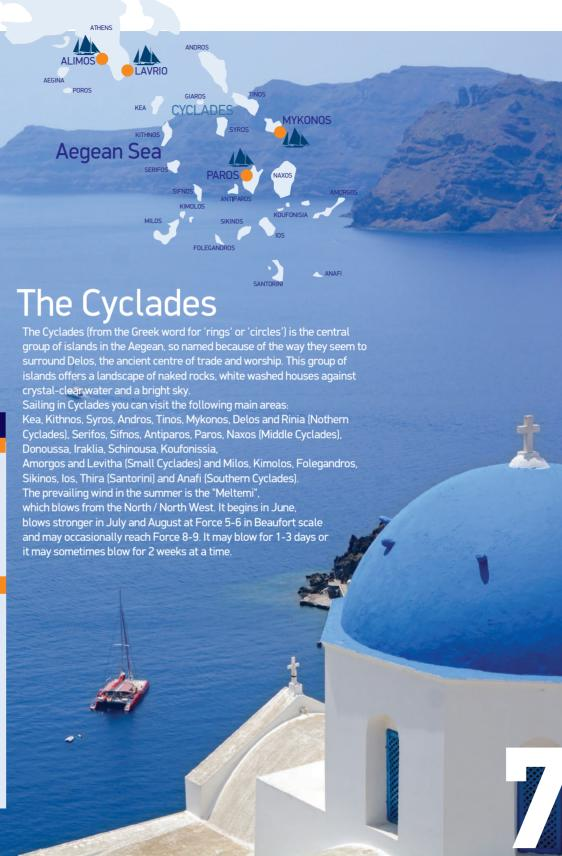
Base Marina Alimos Athens

One week sailing

Alimos - Cape Sounio	22 n.m.
Cape Sounio - Kea	15 n.m.
Kea - Syros (Finikas)	32 n.m.
Syros - Paros	23 n.m.
Paros - Serifos	30 n.m.
Serifos - Kithnos	21 n.m.
Kithnos - Alimos	42 n.m.

Two weeks sailing

Alimos - Cape Sounio	22 n.m.
Cape Sounio - Kea	15 n.m.
Kea - Syros (Finikas)	32 n.m.
Syros - Mykonos	24 n.m.
Mykonos - Naxos	21 n.m.
Naxos - Koufonisia (Schinusa)	17 n.m.
Koufonisia - los	17 n.m.
los - Folegandros	18 n.m.
Folegandros - Milos	30 n.m.
Milos - Sifnos	22 n.m.
Sifnos - Serifos	12 n.m.
Serifos - Kithnos	21 n.m.
Kithnos - Poros	45 n.m.
Poros - Alimos	28 n.m.















atamarans













	LAGOON 450F	LAGOON 440	LAGOON 42	LAGOON 420	LAGOON 400 S2	LAGOON 39
Length	45' 10"	44' 8"	42'	41' 4"	39' 3"	38' 6"
Beam	25' 1"	25' 3"	25' 3"	24' 7"	23' 9"	22' 3"
Draft	4' 3"	4' 3"	4' 1"	4' 2"	4'	4'
Cabins	4 + 1 (4 +2)	4 + 2	4 + 2	4 + 1 (4 + 2)	4 + 2	4 + 2
WC	4 (4 + 1)	4 (5)	4	4 + 1	4	2 (4)
Berths	10	10	10	10	10	10
Engine	YANMAR	YANMAR	YANMAR	YANMAR	YANMAR	YANMAR
Power	2 x 45 HP	2 x 60 HP	2 x 45 HP	2 x 40 HP	2 x 29 HP	2 x 29 HP
	(2 x 57 HP)		(2 x 57 HP)	(2 x 75 HP)	(2 x 45 HP)	(2 x 45 HP)
Water Capacity	350 lt	900 lt	300 lt	350 lt	300 lt	300 lt
Fuel Capacity	1040 lt	650 lt	600 lt	600 lt	400 lt	400 lt
Main sail	BATTENED	BATTENED	BATTENED	BATTENED	BATTENED	BATTENED









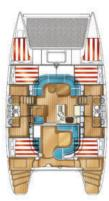


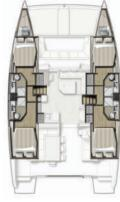


technical specifications













	LAGOON 380 S2	NAUTITECH 47	NAUTITECH 441	BALI 4.5	BALI 4.3	BALI 4.0
Length	37′ 11″	47' 6"	44' 2"	44' 6"	43'	40'
Beam	21' 5"	24' 9"	22' 4"	24' 3"	23′ 3″	22'
Draft	3' 9"	3. 3.	3' 93"	4'	3' 9"	3' 8"
Cabins	4 + 2 (4 + 1)	4 + 2 twin	4 + 2 twin	4 + 2	4 + 2	4 + 2
WC	2	4	4	4	4	4
Berths	10	12	10 (12)	10	10	10
Engine	YANMAR	YANMAR	YANMAR	NANNI	NANNI	NANNI
Power	2 x 21 HP	2 x 55 HP	2 x 40 HP	2 x 40 HP	2 x 40 HP	2 x 20 HP
	(2 x 30 HP)			(2 x 50 HP)		(2 x 40 HP)
Water Capac	city 300 lt	900 lt	800 lt	800 lt	800 lt	800 lt
Fuel Capacit	y 200 lt	400 lt	400 lt	800 lt	800 lt	400 lt
Main sail	BATTENED	BATTENED	BATTENED	BATTENED	BATTENED	BATTENED

























	OCEANIS 50	OCEANIS 48	OCEANIS 45	OCEANIS 41 & 41.1	OCEANIS 38 & 38.1	SUN ODYSSEY 509 ® 519
Length	49' 54"	47' 11"	45' 9"	40' 9"	37' 9"	51' 8"
Beam	14' 76"	15' 7"	14' 9"	13' 9"	13' 1"	15′ 4″
Draft	5' 58"	7' 1"	7′ 5″	6' 4" (7' 2")	6' 10"	7' 5"
Cabins	5 (5 +1)	5	4	3	3	5 + 1
WC	3 + 1	3	2	2	1 (2)	3 + 1
Berths	10	10	8 / 10	6 / 8	6/8	10 / 12
Engine	YANMAR	YANMAR	YANMAR	YANMAR	YANMAR	YANMAR
Power	75 HP	75 HP	54 HP	40 (45) HP	30 HP	80 HP
Water Capacity	564 lt	900 lt	370 lt (570 lt)	240 lt	130 lt	615 lt
Fuel Capacity	235 lt	400 lt	200 lt	200 lt	130 lt	240 lt
Main sail	BATTENED /	BATTENED /	BATTENED /	BATTENED /	BATTENED /	BATTENED /
	FURLING	FURLING	FURLING	FURLING	FURLING	FURLING



























	SUN ODYSSEY 469 & 479			SUN ODYSSEY 379 & 389		BAVARIA 46 CRUISER
	/ D' / "	/E: 4"	/ 4' 40"	25. 2"	40' 2"	/ C' O"
Length	47' 4"	45' 1"	41' 10"	37' 2"	49' 2"	46' 8"
Beam	14' 8"	13' 1"	13′ 1″	12' 4"	15' 3"	14' 3"
Draft	7' 4"	5' 2"	6' 10"	6' 5"	7' 4"	6' 9"
Cabins	4	4	3	3	5	4
WC	4	2	2	1	3	3
Berths	8 / 10	8 / 10	6/8	6/8	10	8/9
Engine	YANMAR	YANMAR	YANMAR	YANMAR	VOLVO	VOLVO
					PENTA D2-75	PENTA D2-55
Power	57 HP	57 HP	40 (45) HP	29 HP	75 HP	55HP
Water Capacity	615 lt	330 lt	330 lt	230 lt	560 lt	360 lt
Fuel Capacity	240 lt	200 lt	200 lt	130 lt	280 lt	210 lt
Main sail	BATTENED /	BATTENED /	BATTENED /	BATTENED /	BATTENED /	BATTENED /
	FURLING	FURLING	FURLING	FURLING	FURLING	FURLING



























	BAVARIA 45 CRUISER	BAVARIA 41 CRUISER	ELAN 50i	ELAN 45i	ELAN 444i	DUFOUR 412 GRAND LARGE
Length	46′ 8″	40' 6"	49' 9"	44'	44'	40′ 5″
Beam	14' 3"	13'	15' 4"	13' 7"	13' 7"	13' 8"
Draft	6' 9"	6' 7"	7' 3"	6' 2"	6' 2"	6' 9"
Cabins	4	3	4	4	4	3
WC	3	2	3	2	2	2
Berths	8/9	6 / 7	8 / 10	8 / 10	8 / 10	6/8
Engine	V0LV0	V0LV0	V0LV0	VOLV0	V0LV0	V0LV0
	PENTA D2-55	PENTA D1-30	PENTA D2-75	PENTA D2-55	PENTA D2-55	
Power	55HP	28HP	75 HP	55 HP	55HP	40 HP
Water Capacity	360 lt	210 lt	605 lt	516 lt	516 lt	380 lt
Fuel Capacity	210 lt	210 lt	295 lt	230 lt	230 lt	200 lt
Main sail	BATTENED /	BATTENED /	BATTENED /	BATTENED /	BATTENED /	BATTENED /
	FURLING	FURLING	FURLING	FURLING	FURLING	FURLING

Bareboats

General Information for Bareboat Charters

The yachts are fully equipped, maintained by a group of specialists and meet all high safety and comfort standards of Sun Yachting company.

Every year our yachts are inspected by the Hellenic Register of Shipping and a new certificate of inspection is issued. Our yachts are equipped with all the safety equipment required such as life rafts, dinghies, life jackets, life belts etc. and all the essential navigation equipment as GPS, VHFs, echo sounders, log, wind, speed instruments etc. We provide all Bareboats with clean laundry, comprehensive sea charts and Greek water pilots. All yachts are delivered to the charterers in excellent technical condition, with full fuel and water tanks.

All tanks have to be filled up at the expenses of the charterer at the time of return. According to Greek Law, an official charter agreement must be signed by both the charterer and the broker. A crew list stating the passport or ID numbers of the members must be onboard. If the crew does not have enough sailing experience or a sailing license, then a skipper is available for hire.

All yachts are risk insured with a deductible insurance policy, as a guarantee, paid to the broker upon embarkation. When a charter boat is returned without damages or lost items, the total amount of the guarantee is refunded.

Every yacht is delivered and returned with the aid of an inventory check list. The inventory list and an acceptance form must be signed by the charterer. Any defective or missing items should be mentioned on the inventory list and the acceptance form, before clients' departure.

Embarkation time is 17:00 pm and disembarkation time is 09:00 am. The yacht should be returned to the base, the afternoon before the end of the charter and check-out next morning.

Bareboat charters start from one of the following marinas:

Marina Alimos (Athens), Marina Lavrion, Marina Lefkas, Marina Gouvia (Corfu), Marina Paroikia (Paros), Marina Tourlos (Mykonos), Marina Skiathos, Marina Volos, Marina Kos, Marina Mandraki (Rhorles)

General Conditions for Bareboat Charters

WAY OF PAYMENT

A. For reservations made at least 5 months prior to the departure date, the way of payment will be:

- 25% upon signing the contract
- 25% after two months period and the rest
- 50% four weeks before yachts departure
- B. For reservations made less than 5 months prior to the departure date, the way of payment will be:
 - 50% upon signing the contract
 - 50% four weeks before yachts departure
- C. In case of reservation within four weeks prior to the departure date, the total charter fee should be paid the day of reservation.

CANCELLATION FEES

- A. In case of cancellation between 3 to 2 months before embarkation, a cancellation fee of 30% will be kept
- B. In case of cancellation between 2 to 1 months before embarkation, a cancellation fee of 50% will be kept

- C. In case of cancellation between 1 month and embarkation, total charter fee will be kept
- D. In any other case which is not mentioned above, the cancellation fee is under negotiation
- E. If the cancelled boat will be re-booked for the same period and under the same conditions, then the total charter fee will be returned, less Euro 300 for cancellation fees.